TOWNSHIP OF UXBRIDGE

PRESENTATION TO BUSINESS IMPROVEMENT AREA

BY

BEN KESTER, DIRECTOR OF PUBLIC WORKS

AND

TOM FOWLE, CHAIR, WATERSHED ADVISORY COMMITTEE

TOPIC

DOWNTOWN FLOOD ALLEVIATION PROJECT

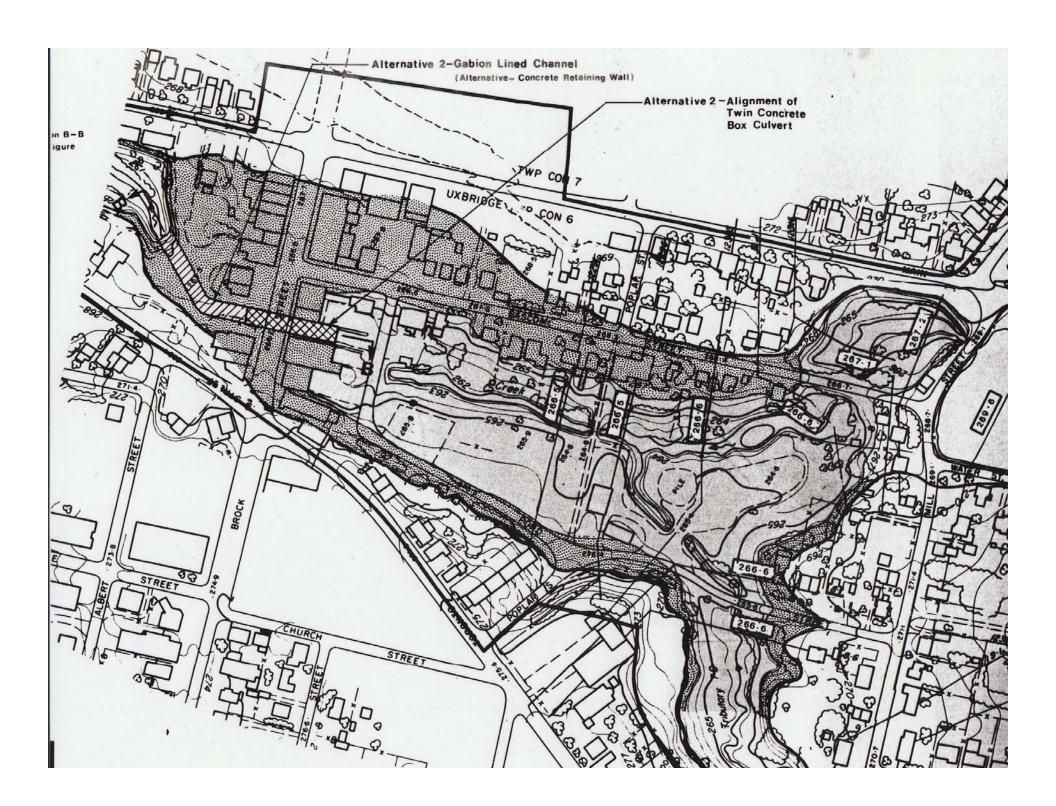
PURPOSE

TO INFORM AND ENGAGE BIA IN EA PROCESS

NOT

PROMOTE ANY PARTICULAR ALTERNATIVE SOLUTION







January 14, 2008

Township of Uxbridge 51 Toronto Street South Uxbridge ON L9P 1T1

Attn: Debbie Leroux,

Clerk

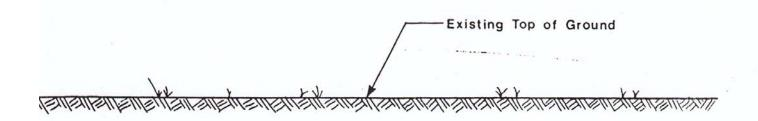
RE: Uxbridge Brook Flood Plain Mapping for Downtown Core

This to advise Council that the Uxbridge Watershed Advisory Committee (UWAC) unanimously passed the following motion at its meeting on January 10, 2008:

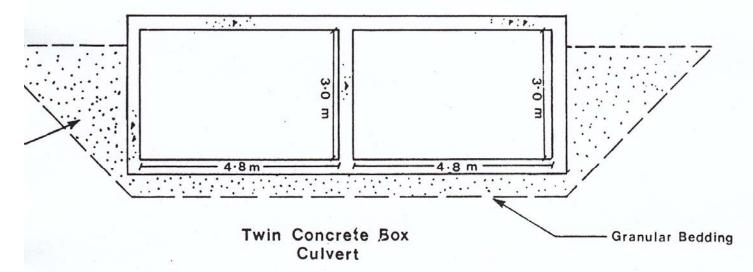
The UWAC recommends to Council that:

- a consultant be engaged to update the 1983 Flood Relief Study prepared by Cumming - Cockburn Associates, including options and costs, and that this update include an expert evaluation of the condition of the existing culvert under Brock Street west; and
- that Council also explore all possible options involving partnerships to share the cost of the study and possible subsequent remedial works.

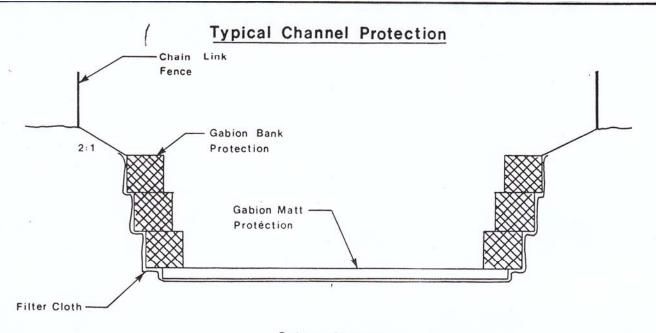
Tom Fowle Chair



Earth Fill (3 Metre Typical)

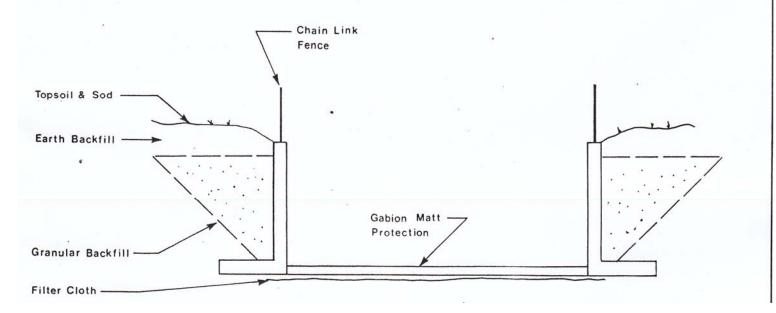


Typical Section



Gabion Channel

1:100



BENEFITS TO PROPERTY OWNERS AND BUSINESSES

ELIMINATE LOSS OF LIFE OR INJURY RISK

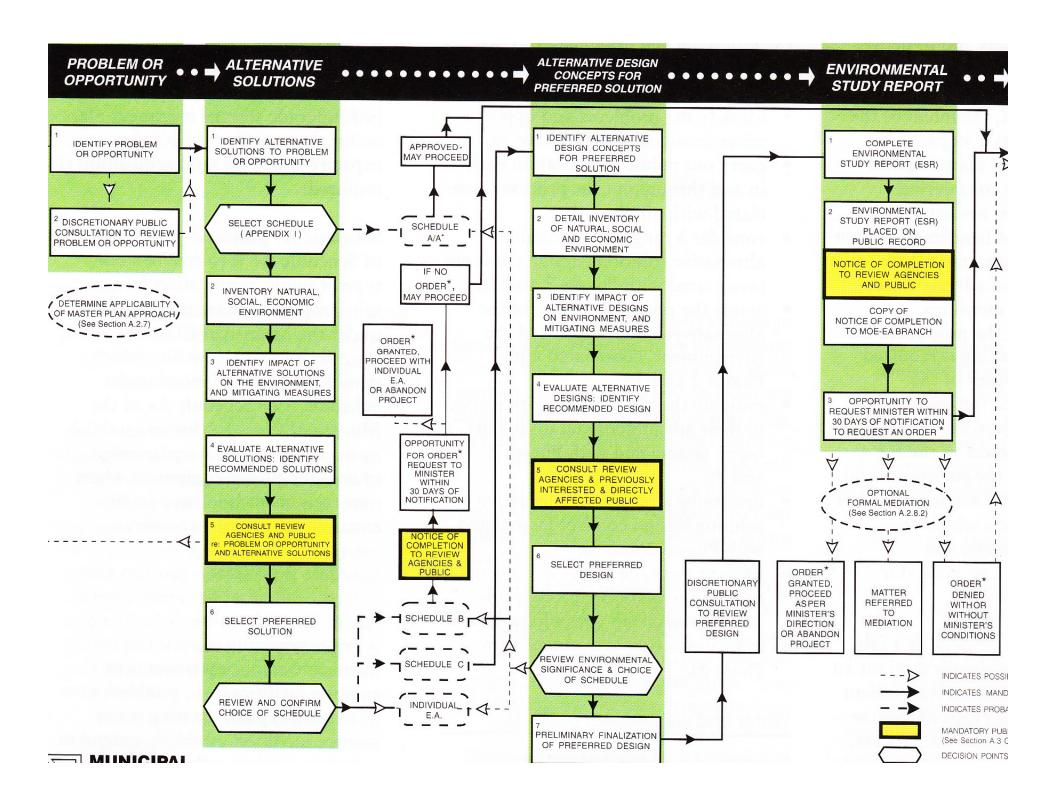
ELIMINATE PROPERTY DAMAGE RISK NOT INSURABLE

REMOVE DEVELOPMENT RESTRICTION
STRICT DEVELOPMENT CONTROLS

POTENTIALLY INCREASE PROPERTY VALUES

FOSTER DOWNTOWN REVITALISATION

CREATE A MORE ATTRACTIVE DOWNTOWN



SELECTION OF PREFERRED ALTERNATIVE SOLUTION BASED ON

ADDRESS REASON(S) FOR PROJECT

FEASIBILITY

ENVIRONMENTAL EFFECTS POSITIVE AND NEGATIVE

COST

COMMENTS BY PUBLIC

TOWNSHIP OF UXBRIDGE

PRESS BRIEFING

BY

BEN KESTER, DIRECTOR OF PUBLIC WORKS

AND

TOM FOWLE, CHAIR, WATERSHED COMMITTEE

TOPIC

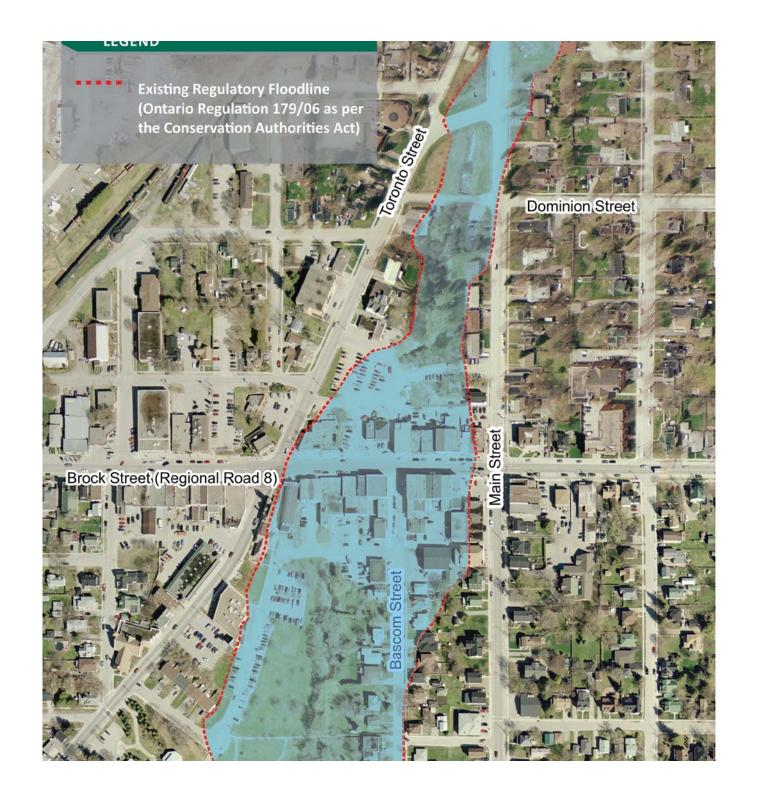
DOWNTOWN FLOOD ALLEVIATION PROJECT

PURPOSE

TO INFORM AND ENGAGE COMMUNITY IN EAPROCESS

NOT

PROMOTE ANY PARTICULAR ALTERNATIVE SOLUTION
















"THE MOST CRITICAL LOCATION FOR FLOOD CONTROL
IS AT BROCK STREET. HERE THE LIMITED FLOW
CAPACITY OF THE CULVERT (IN RELATION TO THE
REGIONAL STORM) AND THE PRESENCE OF COMMERCIAL
STRUCTURES WHICH SPAN THE WIDTH OF THE VALLEY
LANDS CREATS A PRECARIOUS FLOOD HAZARD
CONDITION "

Cumming Cockburn& Associates Limited ☐ October 1983 Section 5-11

"UNDER THE REGIONAL STORM EVENT IT IS ESTIMATED THAT THE DAMAGE TO THE DOWNTOWN CORE WOULD BE IN THE ORDER OF \$5,101,200" Cumming Cockburn& Associates Limited □ October 1983 Section 6-3

CURRENT FLOOD DAMAGE: APPROXIMATELY \$15m THIS IS NOT AN INSURABLE RISK



January 14, 2008

Township of Uxbridge 51 Toronto Street South Uxbridge ON L9P 1T1

Attn: Debbie Leroux,

Clerk

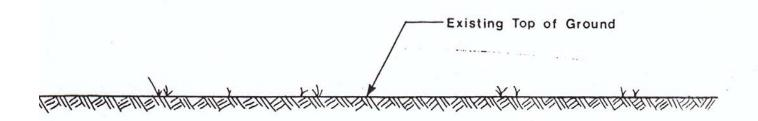
RE: Uxbridge Brook Flood Plain Mapping for Downtown Core

This to advise Council that the Uxbridge Watershed Advisory Committee (UWAC) unanimously passed the following motion at its meeting on January 10, 2008:

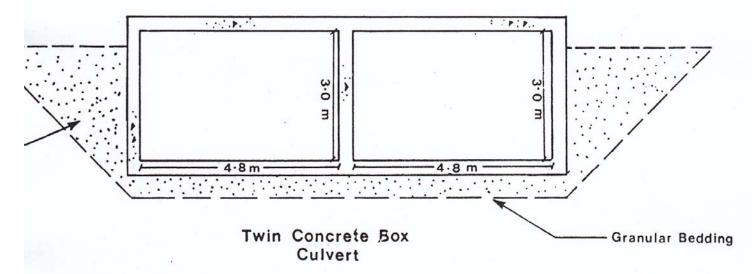
The UWAC recommends to Council that:

- a consultant be engaged to update the 1983 Flood Relief Study prepared by Cumming - Cockburn Associates, including options and costs, and that this update include an expert evaluation of the condition of the existing culvert under Brock Street west; and
- that Council also explore all possible options involving partnerships to share the cost of the study and possible subsequent remedial works.


Tom Fowle Chair



Earth Fill (3 Metre Typical)




Typical Section



Gabion Channel

1:100



PRESENT DEVELOPMENT RESTRICTION IN REGULATED AREA

NO INCREASE IN FOOTPRINT OF EXISTING BUILDINGS PERMITTED

NO NEW BUILDINGS ALLOWED

AS PRACTICAL MATTER: DEVELOPMENT IS FROZEN

BENEFITS TO PROPERTY OWNERS, BUSINESSES AND COMMUNITY

ELIMINATE LOSS OF LIFE OR INJURY RISK

ELIMINATE PROPERTY DAMAGE RISK NOT INSURABLE

REMOVE DEVELOPMENT RESTRICTION
STRICT DEVELOPMENT CONTROLS

POTENTIALLY INCREASE PROPERTY VALUES

FOSTER DOWNTOWN REVITALISATION

CREATE A MORE ATTRACTIVE DOWNTOWN

SELECTION OF PREFERRED ALTERNATIVE SOLUTION BASED ON


ADDRESS REASON(S) FOR PROJECT

FEASIBILITY

ENVIRONMENTAL EFFECTS POSITIVE AND NEGATIVE

COST

COMMENTS BY PUBLIC



NEXT PUBLIC INFORMATION CENTRE

NOVEMBER 2nd AT 6.00 pm

COUNCIL CHAMBER

WE ARE HOPING FOR GOOD ATTENDANCE

YOU CAN HELP BY INFORMING YOUR READERS